EVERCORE September 2020



# Evercore

These materials have been prepared on a confidential basis by the management of Ecopetrol S.A. ("Ecopetrol" or the "Company") to assist interested parties in determining whether they wish to proceed with a further investigation of a transaction involving the Company or one or more of its subsidiaries or businesses. The information contained herein is for discussion purposes only and is not intended to form the basis of any decision by you with respect to any such transaction or otherwise, and does not attempt to present all the information that you may require for purposes of making any such decision. These materials speak as of the date hereof, except where otherwise indicated, and neither the Company nor Evercore Group L.L.C. ("Evercore") undertakes any obligation to update the information contained herein.

Neither the Company nor Evercore makes any representation or warranty (express or implied) as to the accuracy or completeness of the information contained herein and neither of them shall have any liability for the information contained in, or omission from, these materials or in any other written or oral communications to the recipients in the course of the recipients' evaluation of the Company's assets. The information contained herein includes certain statements, estimates and projections provided by the Company's management with respect to anticipated future performance of the Company's assets. Such statements, estimates and projections reflect various assumptions and elements of subjective judgment concerning anticipated results, which assumptions and elements of subjective judgment may or may not prove to be correct. No representations or warranties, express or implied, are made as to the accuracy of such statements, estimates, projections or assumptions. The only information, representation or warranty that will have any legal effect will be as specifically contained or referred to in a definitive purchase or other transaction agreement when, as and if executed, and subject to such limitations and restrictions as may be specified in such definitive agreement. Furthermore, Evercore assumes no responsibility for independent investigation or verification of such information and has relied on such information being complete and accurate in all material respects.

Until the execution of a definitive agreement with you, the Company reserves the right, equally informed to all interested parties, to modify or amend the terms of any potential transaction involving the Company, to accept or reject, in whole or in part, any offer made with respect to any transaction, and to withdraw from any further discussions, negotiations or transaction. These materials do not constitute an offer to sell to or solicitation of an offer to purchase any security from any person or in any jurisdiction in which such an offer or solicitation is not authorized or would be unlawful.

# **Ecopetrol S.A.**

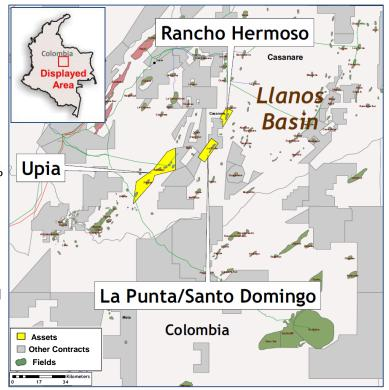
# **Ronda Campos Ecopetrol 2020**



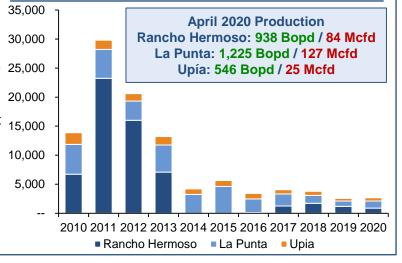
The Ecopetrol Group ("Ecopetrol") is offering its interest in certain assets in the prolific Llanos, Upper Magdalena Valley and Middle Magdalena Valley basins. The portfolio of assets are comprised of a very well understood portfolio of high-quality, light to medium oil conventional fields with readily available potential for base production optimization, operational improvements, workovers, infill drilling, near field exploration and secondary recovery projects. The fields are located amidst existing extensive infrastructure and access to established and mature transport routes and markets for oil and gas. Contractual agreements with the ANH are in place until depletion of resources. Evercore Group L.L.C ("Evercore") has been retained as exclusive financial advisor to Ecopetrol.

## Llanos Basin (Casanare) Assets Overview

- Extensively studied and well understood assets with quantified development and near field exploration upside in the highly prolific central area of the Llanos basin in eastern Colombia
- Developed fields are spread out over three distinct blocks located approximately 265 km to the east of Bogota and 90 km to the southeast of Yopal (Casanare)
  - Upía block: Hocol operated Santiago,
    Palmar, Trompillos and Juncal fields (100% WI Hocol)
  - Rancho Hermoso block: Canacol operated Rancho Hermoso field (100% WI Hocol in Mirador formation / 70% WI Hocol in all other formations)
  - La Punta block: Hocol operated La Punta,
    Santo Domingo and Juape fields (100% WI Hocol)
- Currently producing fields within the aforementioned blocks exhibit medium to light oil production (API = 18-36°) with existing facilities and well established export routes to market in relatively developed areas
- The Upía block is a premier asset with a long runway of significant cash flow generation (including non-operational income from services provided to other parties):
  - It is located 80 km from the city of Yopal and 14 km from the municipality of Maní, to 25,000 the southwest of the Cusiana river
  - The different closures discovered to date are associated with structural highs against faults producing mainly from the Mirador and Une formations
  - Both reservoirs exhibit excellent reservoir quality (φ>16% and K>500 mD) and strong aquifer support
  - Multiple exploratory prospects have been identified and show promising economics



**Upía – Rancho Hermoso – La Punta Historical Gross Production (Boed)** 



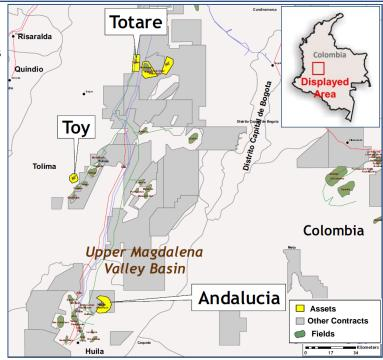
EVERCORE September 2020

### Llanos Basin (Casanare) Assets Overview

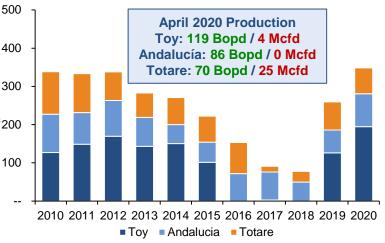
- The Rancho Hermoso block exhibits sizeable remaining reserves supported by a significant potential of active reservoir management opportunities, infill drilling and multi-zone recompletions
  - It is located 90 km to the southeast of the city of Yopal, between the municipalities of El Yopal and Orocué
  - The field has been highly prolific achieving a peak gross production of ~31 KBoepd (~94% oil) in 2012 after active drilling and workover campaigns in the Une, Barco and Mirador formations
  - There is historical production and/or upside opportunities in at least six proven formations across the field structure (Ubaqué, Gachetá, Guadalupe, Barco, Mirador, Carbonera C7)
  - The light oil, high reservoir quality and strong active aquifer suggest the possibility of achieving a substantially higher recovery factor than estimated based on cumulative production to date
  - Near field exploration opportunities have been mapped and defined via available 3D seismic
- The La Punta block presents additional development potential by ready-to-implement workover projects, several exploratory multi-target opportunities that have already been mapped and additional unquantified exploratory potential at Une and Gachetá formations

# Upper Magdalena Valley Basin (Huila-Tolima) Assets Overview

- Turnkey assets with existing facilities and infrastructure in place with enough capacity to support scaled full-field development opportunities
- The assets produce mostly light oil (API = 17-33°) from high reservoir quality conventional sandstones (φ<sub>avg</sub>>17%, K<sub>avg</sub>>100 mD) under volumetric expansion and weak aquifer support during primary depletion
- The original drive mechanisms and low recovery factors currently estimated suggest an important upside in the implementation (Toy/Totare) or reactivation (Andalucía) of waterflood and subsequent EOR projects
- The Toy field, located in the Girardot sub-basin, exhibits a relatively low current recovery factor of 10%, suggesting a long runway for upside
- Discovered and producing fields are distributed over three distinct contracts with 100% WI and Hocol as the operator: Toy contract (Toy field in Tolima), Armero contract (Totare field in Tolima) and Huila contract (Andalucía field in Huila)
- The Totare field, located 28 km from the city of lbague, exhibits a current recovery factor of 8%, with estimated 14% recovery factor under primary depletion via active field management
- The Andalucía field, located 51 km from the city of 200 Neiva, already experienced a waterflood through 2007, with the immediate option of reactivating or 100 converting 6 injectors and 3 producers



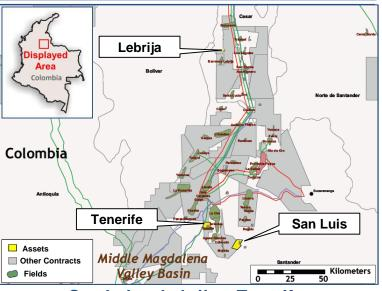
Toy – Totare – Andalucía Historical Gross Production (Boed)



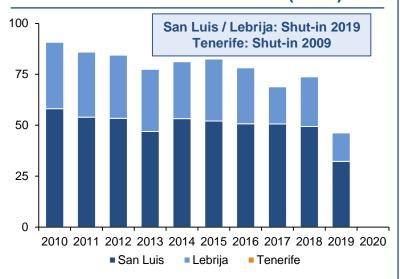
EVERCORE September 2020

# Middle Magdalena Valley Basin (Santander-Cesar) Assets Overview

- The assets in this area are located in one of the most active and prolific basins in the country with an extensive nearby pipeline and road infrastructure and in the vicinity of Ecopetrol's Barrancabermeja refinery
- Ecopetrol holds 100% WI participation in the three assets and is the operator
- The San Luis and Tenerife fields are strategically located to the south of a train of highly productive fields such as Casabe and La Cira
- The San Luis field exhibits a very low current recovery factor of ~2%, supporting several infill drilling and workover opportunities that could increase the primary recovery factor to ~7%
  - Very light oil (API = 36°) is produced from the Mugrosa, Esmeraldas and La Paz shallow formations (~3,000' TVD)
  - Good quality 3D seismic is available
  - Deeper intervals such as Lisama and Umir 100 have exploratory potential
- The Tenerife field also exhibits a low current recovery factor of ~2%, which could increase to 9% via drilling of 21 infill locations
  - Light oil (API = 20°) is produced from the Mugrosa formation (~7,200' TVD)
- The Lebrija field produces light oil (API = 27°) from the Lisama and Umir formations (~5,000' 6,000' TVD)
- Additional recovery factor increase upside via waterflooding for all three assets, which is a recovery technique widely proved in the Middle Magdalena Valley basin in analogue formations



San Luis – Lebrija – Tenerife Historical Gross Production (Boed)



#### **Process Overview**

- Ecopetrol will be conducting a broad auction process for companies who qualify under the criteria established by ANH's "Acuerdo 02 de 2017"
- Online virtual data room ("VDR") is available upon execution of a confidentiality agreement
- Key process dates:
  - Online virtual data room ("VDR") available September 28<sup>th</sup>, 2020
  - Management presentations will be held remotely during October and November, 2020
  - Auction date scheduled for December 3<sup>rd</sup>, 2020
- All inquiries should be directed to Evercore
- Contact Ignacio Scuseria for a confidentiality agreement and access to the online VDR

#### **Evercore Contacts**

#### Randy Crath

Senior Managing Director +1 832-491-2021 randy.crath@evercore.com

## Ignacio Scuseria

Managing Director +1 646-468-8539 ignacio.scuseria@evercore.com \*Process Lead

#### Felipe Gallego

Vice President - Engineer +1 713-397-8336 felipe.gallego@evercore.com \*Technical Lead

#### **Julian Talley**

Vice President - Geology +1 281-740-8624 julian.talley@evercore.com